
Attachment 3 – Site Photos





2: View of streetscape along Bellevue Road North west of the site.





4: Streetscape on Bellevue Road East of the subject site.






6: Existing shed to rear of church hall.













12: Western elevation of the Church as viewed from No.11 Bellevue Road.





14: View of adjoining properties on Figtree Crescent to the West of the subject site.





16: Adjoining properties on Benney Avenue to the South west of the subject site.





18: Adjoining properties on Benney Avenue to the South west of the subject site.





20: Adjoining properties 42 Princes Highway and 2A Benney Avenue as viewed from the subject site facing South.






22: Rear parking and elevation of adjoining commercial/retail development on Bellevue Road.





24: The subject site as viewed from Benney Avenue. Photo taken forward of No.2 Benney Avenue.





26: No.2A Benney Avenue as viewed from Benney Avenue.





28: Adjoining commercial/retail development as viewed form Princes Highway.

